

### Massachusetts Department of Environmental Protection Pr

Bureau of Resource Protection - Wetlands

# WPA Form 3 – Notice of Intent

Massachusetts Wetlands Protection Act M.G.L. c. 131, §40

Provided by MassDEP:

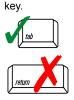
MassDEP File Number

Document Transaction

Number

Townsend City/Town

#### Important: When filling out forms on the computer, use only the tab key to move your cursor - do not use the return



Note: Before completing this form consult your local Conservation Commission regarding any municipal bylaw or ordinance.

1. Project Location (**Note:** electronic filers will click on button to locate project site):

	Depot Street	Townsend <del>b. City/Town</del>	01469 c <del>. Zip Code</del>			
	a. Street Address	b. oxyriown	0. 210 0000			
	Latitude and Longitude:	d. Latitude	e. Longitude			
	Map 51, 26, 34, 33, 41 f <del>. Assessors Map/Plat Number</del>	Please see Project Loca <del>g. Parcel /Lot Number</del>	ation in Attachment A.			
2.	Applicant:					
	Stephen Meehan   a. First Name b. Last Name					
	Squannacook Greenways, Inc. c. Organization					
	88 South Harbor Road d. Street Address					
	Townsend e. City/Town	MA f <del>. State</del>	01469 g. <del>Zip Code</del>			
	978-660-5916 (mobile) <del>h. Phone Number</del>	northmann12@aol.com j-Email Address				
3.	Property owner (required if different from appli	cant): Check if more	than one owner			
	a. First Name b. Last Name					
	Massachusetts Bay Transportation Authority (Net. Organization	MBTA)				
	10 Park Plaza <del>d. Street Address</del>					
	Boston e. City/Town	MA f. State	02116 <del>g. Zip Code</del>			

		essachusetts Department of Environm reau of Resource Protection - Wetlands	ental P	rotection	Provided by MassDEP: MassDEP File Number
	Ν	PA Form 3 – Notice of Int	ent		
	Ma	ssachusetts Wetlands Protection Act M.	G.L. c. '	131, §40	Document Transaction
					Number
					Townsend <del>City/Town</del>
		h. Phone Number i. Fax Number	j. Email ade	dress	
	4.	Representative (if any):			
		a. First Name	— <del>b</del>	. Last Name	
		c. Company			
		d. Street Address			
		e. City/Town	f <del>. State</del>		g. Zip Code
	5.	h. Phone Number i. Fax Number Total WPA Fee Paid (from NOI Wetland Fee Tra a. Total Fee Paid b. State Fee	insmittal	Form):	c. City/Town Fee Paid
	Α.	General Information (continued)			
	6.	General Project Description:			
		Construct the Squannacook River Rail Trail on I Greenways, Inc., a MA-registered nonprofit corp replaced with a compacted aggregate trail. Mos undisturbed. (See Attachments for Project Narra Certificate EEA#15876.	ooration. t of the 8	Rails and ties 0-foot wide ri	s to be removed and ght of way will remain
	7a.	Project Type Checklist: (Limited Project Types	see Secti	on A. 7b.)	
		1. Single Family Home	2.	Residenti	al Subdivision
		3. Commercial/Industrial	4.	Dock/Pie	r
n3.doc • re	v. 2/8/2	2018			

Page 2 of 9

Bu <b>M</b>	Massachusetts Department of Environmental Protection Bureau of Resource Protection - Wetlands WPA Form 3 – Notice of Intent Massachusetts Wetlands Protection Act M.G.L. c. 131, §40		Provided by MassDEP: MassDEP File Numbe Document Transaction Number			
						Townsend City/Town
	5.	Utilities		6.	Coastal e	ngineering Structure
fore	7. estry)	Agriculture (	e.g., cranberries,	8.	Transport	ation
	9.	Other				
7b.		ogical Restorati nd)?		ect to 310 CMI	R 10.24 (co ect applies to	
	<del>2. Limi</del>	ted Project Type				
	CMR	10.24(8), 310 C	vity is eligible to be treat CMR 10.53(4)), complet cklist and Signed Certifi	e and attach Ap		
8.	Prope	erty recorded a	t the Registry of Deeds	for:		
	South <del>a. Cou</del>		gistry of Deeds	— b. Certif	icate # (if regis	stered land)

### B. Buffer Zone & Resource Area Impacts (temporary & permanent)

- 1. Buffer Zone Only Check if the project is located only in the Buffer Zone of a Bordering Vegetated Wetland, Inland Bank, or Coastal Resource Area.
- 2. Inland Resource Areas (see 310 CMR 10.54-10.58; if not applicable, go to Section B.3, Coastal Resource Areas).

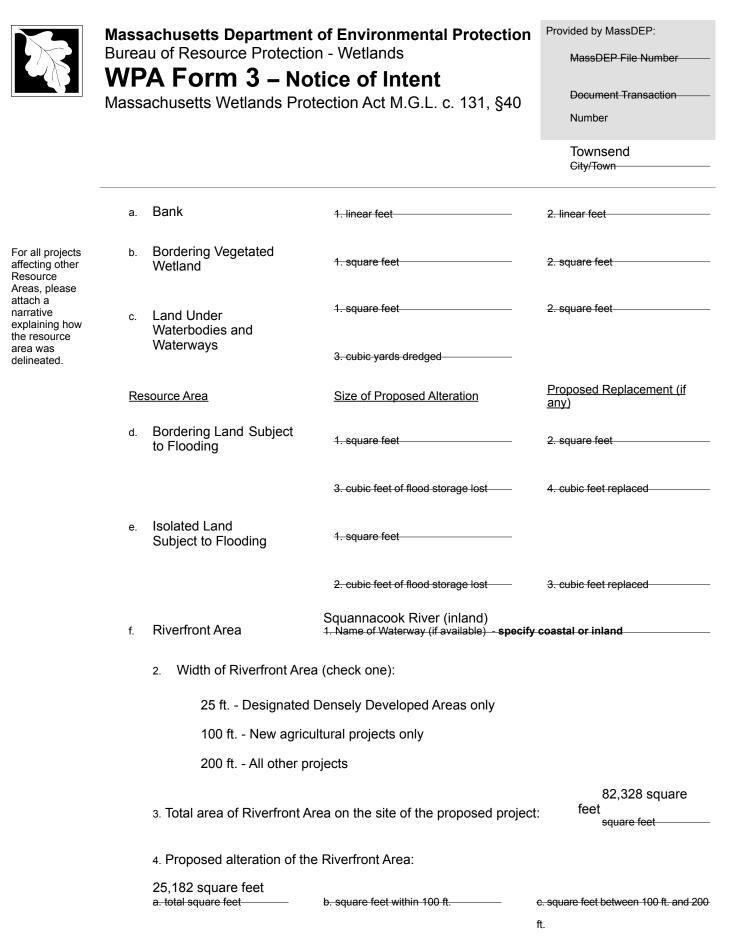
Check all that apply below. Attach narrative and any supporting documentation describing how the project will meet all performance standards for each of the resource areas altered, including standards requiring consideration of alternative project design or location.

## B. Buffer Zone & Resource Area Impacts (temporary & permanent) (cont'd)

Resource	Area
----------	------

Size of Proposed Alteration

Proposed Replacement (if any)



<b>B. Bu</b> (cont'd)		urce Area Impacts (temp	orary & permanent)
proje	ect will meet all performan	tach narrative and supporting docu ce standards for each of the resour tion of alternative project design or	ce areas altered, including
Reso	ource Area	Size of Proposed Alteration	Proposed Replacement (if any)
a. I	Designated Port Areas	Indicate size under Land Under	the Ocean, below
b. I	Land Under the Ocean	1. square feet	
		2. cubic yards dredged	
c. I	Barrier Beach	Indicate size under Coastal Bea below	ches and/or Coastal Dunes
d. (	Coastal Beaches	1. square feet	2. cubic yards beach nourishment
e. (	Coastal Dunes	1. square feet	2. cubic yards dune nourishment
		Size of Proposed Alteration	Proposed Replacement (if any)
f. (	Coastal Banks	1. linear feet	
q. I	Rocky Intertidal Shores	1. square feet	

# Massachusetts Department of Environmental Protection Bureau of Resource Protection - Wetlands

1

Dureau or Resource r	
WPA Form 3	- Notice of Intent

Massachusetts Wetlands Protection Act M.G.L. c. 131, §40

MassDEP File Number

Document Transaction

Number

Townsend	
City/Town	

Provided by MassDEP:

5. Has an alternatives analysis been done and is it attached to this NOI?	Yes	No
6. Was the lot where the activity is proposed created prior to August 1, 996?	Yes	No

3. Coastal Resource Areas: (See 310 CMR 10.25-10.35)

Note: for coastal riverfront areas, please complete Section B.2.f. above.

Online Users: Include your document transaction number (provided on your receipt page) with all supplementary information you submit to

the Department.

Bu <b>M</b>	reau of Resource Prote /PA Form 3 –		Provided by MassDEP: MassDEP File Number Document Transaction Number
			Townsend <del>City/Town</del>
	h. Salt Marshes	1. square feet	2. sq ft restoration, rehab., creation
	i. Land Under Salt Ponds	1. square feet	
		2. cubic yards dredged	
	j. Land Containing Shellfish	1. square feet	
	k. Fish Runs	Indicate size under Coastal Banks, i Ocean, and/or inland Land Under W above	
		1. cubic yards dredged	
	I. Land Subject to Coastal Storm Flowage	1. square feet	
4.	Restoration/Enhancem If the project is for the purp square footage that has be amount here.	nent lose of restoring or enhancing a wetland re len entered in Section B.2.b or B.3.h above	source area in addition to a, please enter the additio
	a. square feet of BVW	b. square feet of Sa	alt Marsh
5.	Project Involves Strear	n Crossings	
	a. number of new stream crossing	gs b. number of replac	cement stream crossings

### C. Other Applicable Standards and Requirements

This is a proposal for an Ecological Restoration Limited Project. Skip Section C and complete Appendix A: Ecological Restoration Limited Project Checklists – Required Actions (310 CMR 10.11).

### Streamlined Massachusetts Endangered Species Act/Wetlands Protection Act Review

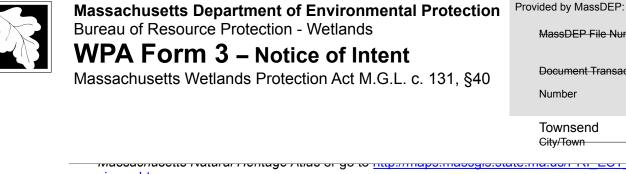
1. Is any portion of the proposed project located in **Estimated Habitat of Rare Wildlife** as indicated on the most recent Estimated Habitat Map of State-Listed Rare Wetland Wildlife published by the Natural Heritage and Endangered Species Program (NHESP)? To view habitat maps, see the Massachusetts Natural Heritage Atlas or go to http://maps.massgis.state.ma.us/PRL\_EST\_HAB/

MassDEP File Number

**Document Transaction** 

Number

Townsend City/Town



viewer.htm.	
a. Yes No	If yes, include proof of mailing or hand delivery of NOI to:
	Natural Heritage and Endangered Species Program Division of Fisheries and Wildlife 1 Rabbit Hill Road Westborough, MA 01581
August 2, 2017 b. Date of map	Phone: (508) 389-6360

If yes, the project is also subject to Massachusetts Endangered Species Act (MESA) review (321 CMR 10.18). To qualify for a streamlined, 30-day, MESA/Wetlands Protection Act review, please complete Section C.1.c, and include requested materials with this Notice of Intent (NOI); OR complete Section C.2.f. if applicable. If MESA supplemental information is not included with the NOI, by completing Section 1 of this form, the NHESP will require a separate MESA filing which may take up to 90 days to review (unless noted exceptions in Section 2 apply, see below).

c. Submit Supplemental Information for Endangered Species Review

1. Percentage/acreage of property to be altered:

(a) within wetland Resource Area	See Attachment F for "No take" letter from Natural Heritage & Endangered Species program: percentage/acreage	
	percentagoracieage	

percentage/acreage

Assessor's Map or right-of-way plan of site 2

(b) outside Resource Area

- 2. Project plans for entire project site, including wetland resource areas and areas outside of wetlands jurisdiction, showing existing and proposed conditions, existing and proposed tree/ vegetation clearing line, and clearly demarcated limits of work
  - (a) Project description (including description of impacts outside of wetland resource area & buffer zone)
  - Photographs representative of the site (b)

### C. Other Applicable Standards and Requirements (cont'd)

(c) MESA filing fee (fee information available at http://www.mass.gov/dfwele/dfw/nhesp/ regulatory review/mesa/mesa fee schedule.htm). Make check payable to "Commonwealth of Massachusetts - NHESP" and mail to NHESP at



### Massachusetts Department of Environmental Protection Province Protection

Bureau of Resource Protection - Wetlands

## WPA Form 3 – Notice of Intent

Massachusetts Wetlands Protection Act M.G.L. c. 131, §40

Provided	by	MassDEP:
----------	----	----------

MassDEP File Number

Document Transaction

Number

Townsend City/Town

above address

Projects altering 10 or more acres of land, also submit:

- (d) Vegetation cover type map of site
- (e) Project plans showing Priority & Estimated Habitat boundaries
- (f) OR Check One of the Following
- Project is exempt from MESA review. Attach applicant letter indicating which MESA exemption applies. (See 321 CMR 10.14, <u>http://www.mass.gov/dfwele/dfw/nhesp/regulatory\_review/mesa/</u> <u>mesa\_exemptions.htm</u>; the NOI must still be sent to NHESP if the project is within estimated habitat pursuant to 310 CMR 10.37 and 10.59.)
- 2. Separate MESA review ongoing.

a. NHESP Tracking #

b. Date submitted to

NHESP

- Separate MESA review completed. Include copy of NHESP "no Take" determination or valid Conservation & Management Permit with approved plan.
- 3. For coastal projects only, is any portion of the proposed project located below the mean high water line or in a fish run?
  - a. Not applicable project is in inland resource area only b. Yes No

If yes, include proof of mailing, hand delivery, or electronic delivery of NOI to either:

South Shore - Cohasset to Rhode Island border, No and the Cape & Islands:

Division of Marine Fisheries -Southeast Marine Fisheries Station Attn: Environmental Reviewer 836 South Rodney French Blvd. New Bedford, MA 02744 Email: <u>DMF.EnvReview-South@state.ma.us</u> North Shore - Hull to New Hampshire border:

Division of Marine Fisheries -North Shore Office Attn: Environmental Reviewer 30 Emerson Avenue Gloucester, MA 01930 Email: <u>DMF.EnvReview-North@state.ma.us</u>

Also if yes, the project may require a Chapter 91 license. For coastal towns in the Northeast Region, please contact MassDEP's Boston Office. For coastal towns in the Southeast Region, please contact MassDEP's Southeast Regional Office.



### Massachusetts Department of Environmental Protection Pro

Bureau of Resource Protection - Wetlands

## WPA Form 3 – Notice of Intent

Massachusetts Wetlands Protection Act M.G.L. c. 131, §40

MassDEP File Number

Document Transaction

Number

Townsend City/Town

## C. Other Applicable Standards and Requirements (cont'd)

4. Is any portion of the proposed project within an Area of Critical Environmental Concern (ACEC)?

a. Yes	No	If yes, provide name of ACEC (see instructions to WPA Form 3 or MassDEP Website for ACEC locations). <b>Note:</b> electronic filers click on Website.
Squannas <del>b. ACEC</del>	sit	

5. Is any portion of the proposed project within an area designated as an Outstanding Resource Water (ORW) as designated in the Massachusetts Surface Water Quality Standards, 314 CMR 4.00?

a. Yes No

6. Is any portion of the site subject to a Wetlands Restriction Order under the Inland Wetlands Restriction Act (M.G.L. c. 131, § 40A) or the Coastal Wetlands Restriction Act (M.G.L. c. 130, § 105)?

- a. Yes No
- 7. Is this project subject to provisions of the MassDEP Stormwater Management Standards?
  - a. Yes. Attach a copy of the Stormwater Report as required by the Stormwater Management Standards per 310 CMR 10.05(6)(k)-(q) and check if:
    - 1. Applying for Low Impact Development (LID) site design credits (as described in Stormwater Management Handbook Vol. 2, Chapter 3)
    - 2. A portion of the site constitutes redevelopment
    - 3. Proprietary BMPs are included in the Stormwater Management System.
  - b. No. Check why the project is exempt:
    - 1. Single-family house
    - 2. Emergency road repair
    - 3. Small Residential Subdivision (less than or equal to 4 single-family houses or less than or equal to 4 units in multi-family housing project) with no discharge to Critical Areas.

### D. Additional Information

This is a proposal for an Ecological Restoration Limited Project. Skip Section D and complete Appendix A: Ecological Restoration Notice of Intent – Minimum Required Documents (310 CMR 10.12).

Applicants must include the following with this Notice of Intent (NOI). See instructions for details.

Online Users: Include your document transaction number (provided on your receipt page) with all supplementary information you submit to the Department.



### Massachusetts Department of Environmental Protection Provided by MassDEP:

Bureau of Resource Protection - Wetlands

## WPA Form 3 – Notice of Intent

Massachusetts Wetlands Protection Act M.G.L. c. 131, §40

AassDEP File Number	
Ocument Transaction	

Number

Townsend City/Town

**Online Users:** Attach the document transaction number (provided on your receipt page) for any of the following information you submit to the Department.

- 1. USGS or other map of the area (along with a narrative description, if necessary) containing sufficient information for the Conservation Commission and the Department to locate the site. (Electronic filers may omit this item.)
- 2. Plans identifying the location of proposed activities (including activities proposed to serve as a Bordering Vegetated Wetland [BVW] replication area or other mitigating measure) relative to the boundaries of each affected resource area.

### D. Additional Information (cont'd)

- Identify the method for BVW and other resource area boundary delineations (MassDEP BVW Field Data Form(s), Determination of Applicability, Order of Resource Area Delineation, etc.), and attach documentation of the methodology.
- 4. List the titles and dates for all plans and other materials submitted with this NOI.

Please refer to the List of Attachments, a. <del>Plan Title</del>		
b. Prepared By	c. Signed and Stamped by	
d. Final Revision Date	e. Scale	
f. Additional Plan or Document Title	g. Date	
If there is more than one property owner, please attach a list of these property owners not listed on this form.		
Attach proof of mailing for Natural Heritage and Endangered Species Program, if needed.		

- 7. Attach proof of mailing for Massachusetts Division of Marine Fisheries, if needed.
- 8. Attach NOI Wetland Fee Transmittal Form
- 9. Attach Stormwater Report, if needed.

5.

6.



## Massachusetts Department of Environmental Protection Provided by MassDEP:

Bureau of Resource Protection - Wetlands

# WPA Form 3 – Notice of Intent

Massachusetts Wetlands Protection Act M.G.L. c. 131, §40

ou 29
lassDEP File Number
ocument Transaction
lumber
ownsend

Townsence City/Town

A

£

Ν

### E. Fees

1. district housing	Fee Exempt: No filing fee shall be assessed for projects of any city, town, county, or of the Commonwealth, federally recognized Indian tribe housing authority, municipal authority, or the Massachusetts Bay Transportation Authority.		
Applicants must submit the following information (in addition to pages 1 and 2 of the NOI Wetland Fee Transmittal Form) to confirm fee payment:			
<del>2. Muni</del>	icipal Check Number	<del>3. Check date</del>	
4. State	Check Number	5. Check date	

Squannacook Greenways, Inc.	
6. Payor name on check: First Name	7. Payor name on check: Last Name
o. r ayor hame on oncolk. r hot name	T. Tayor hame on oncok. East hame

## F. Signatures and Submittal Requirements

I hereby certify under the penalties of perjury that the foregoing Notice of Intent and accompanying plans, documents, and supporting data are true and complete to the best of my knowledge. I understand that the Conservation Commission will place notification of this Notice in a local newspaper at the expense of the applicant in accordance with the wetlands regulations, 310 CMR 10.05(5)(a).

I further certify under penalties of perjury that all abutters were notified of this application, pursuant to the requirements of M.G.L. c. 131, § 40. Notice must be made by Certificate of Mailing or in writing by hand delivery or certified mail (return receipt requested) to all abutters within 100 feet of the property line of the project location.

2. Date
4. Date
6. Date

### For Conservation Commission:

Two copies of the completed Notice of Intent (Form 3), including supporting plans and documents,



### Massachusetts Department of Environmental Protection Pro

Bureau of Resource Protection - Wetlands

# WPA Form 3 – Notice of Intent

Massachusetts Wetlands Protection Act M.G.L. c. 131, §40

Provided by MassDEP:

MassDEP File Number

Document Transaction

Number

Townsend City/Town

two copies of the NOI Wetland Fee Transmittal Form, and the city/town fee payment, to the Conservation Commission by certified mail or hand delivery.

#### For MassDEP:

One copy of the completed Notice of Intent (Form 3), including supporting plans and documents, one copy of the NOI Wetland Fee Transmittal Form, and a **copy** of the state fee payment to the MassDEP Regional Office (see Instructions) by certified mail or hand delivery.

### Other:

If the applicant has checked the "yes" box in any part of Section C, Item 3, above, refer to that section and the Instructions for additional submittal requirements.

The original and copies must be sent simultaneously. Failure by the applicant to send copies in a timely manner may result in dismissal of the Notice of Intent.

### **Massachusetts Department of Environmental Protection** Bureau of Resource Protection - Wetlands **NOI Wetland Fee Transmittal Form**

Massachusetts Wetlands Protection Act M.G.L. c. 131, §40

Important:			
When filling	out		

### **A.** Applicant Information

forms on the computer, use	1.	Location of Project:		
only the tab key to move		Depot Street	Townsend	
your cursor -		a. Street Address	b. City/Town	
do not use the return key.				
		c. Check number	d. Fee amount	
	2.	Applicant Mailing Address:		
return		Stephen	Meehan	
		a. First Name	b. Last Name	
		Squannacook Greenways, Inc.		
		c. Organization		
		88 South Harbor Road d. Mailing Address		
		,		
		Townsend e. City/Town	MA f. State	01469
		e. Gity fown	I. Oldie	g. Zip Code
		978-660-5916	northmann12@aol.com	
		(mobile) h. Phone Numberi. Fax Number	j. Email Address	
	3.	Property Owner (if different):		
		a. First Name	b. Last Name	
			•	
		Massachusetts Bay Transportation Authority (MBT. c. Organization	A)	
		10 Park Plaza d. Mailing Address		
		d. Maning Address		
		Boston	MA	02116
		e. City/Town	f. State	g. Zip Code
		h. Phone Number i. Fax Number	j. Email Address	
To coloridate		_		

To calculate filing fees, refer to the category fee list and examples in the instructions for filling out WPA Form 3 (Notice of Intent).

### **B.** Fees

Fee should be calculated using the following process & worksheet. Please see Instructions before filling out worksheet.

Step 1/Type of Activity: Describe each type of activity that will occur in wetland resource area and buffer zone.

Step 2/Number of Activities: Identify the number of each type of activity.

### Massachusetts Department of Environmental Protection Bureau of Resource Protection - Wetlands NOI Wetland Fee Transmittal Form

Massachusetts Wetlands Protection Act M.G.L. c. 131, §40

Step 3/Individual Activity Fee: Identify each activity fee from the six project categories listed in the instructions.

**Step 4/Subtotal Activity Fee:** Multiply the number of activities (identified in Step 2) times the fee per category (identified in Step 3) to reach a subtotal fee amount. Note: If any of these activities are in a Riverfront Area in addition to another Resource Area or the Buffer Zone, the fee per activity should be multiplied by 1.5 and then added to the subtotal amount.

Step 5/Total Project Fee: Determine the total project fee by adding the subtotal amounts from Step 4.

**Step 6/Fee Payments:** To calculate the state share of the fee, divide the total fee in half and subtract \$12.50. To calculate the city/town share of the fee, divide the total fee in half and add \$12.50.

# **B. Fees** (continued) Step 1/Type of Activity Step 2/Number Step 3/ Step 4/Subtotal Individual of Activities **Activity Fee** Activity Fee \$110.00 \$110.00 Category 1 1 Step 5/Total Project Fee: \$110.00 Step 6/Fee Payments:

### **Massachusetts Department of Environmental Protection** Bureau of Resource Protection - Wetlands

### **NOI Wetland Fee Transmittal Form**

Massachusetts Wetlands Protection Act M.G.L. c. 131, §40

Total Project Fee:	\$110.00 a. Total Fee from Step 5
State share of filing Fee:	\$42.50 <del>b. 1/2 Total Fee <b>less \$</b>12.50</del>
City/Town share of filling Fee:	\$67.50 <del>c. 1/2 Total Fee <b>plus</b> \$12.50</del>

### **C. Submittal Requirements**

a) Complete pages 1 and 2 and send with a check or money order for the state share of the fee, payable to the Commonwealth of Massachusetts.

Department of Environmental Protection Box 4062 Boston, MA 02211

b) **To the Conservation Commission:** Send the Notice of Intent or Abbreviated Notice of Intent; a **copy** of this form; and the city/town fee payment.

**To MassDEP Regional Office** (see Instructions): Send a copy of the Notice of Intent or Abbreviated Notice of Intent; a **copy** of this form; and a **copy** of the state fee payment. (E-filers of Notices of Intent may submit these electronically.)